

BULLETIN No. 2

Competition of the Central Calendar (coefficient of 1.10)

1. ORGANIZATOR

Klub Orientacji Sportowej BnO Szczecin Ul. Somosierry 32c 71-181 Szczecin

2. PARTNERS

























3. ORGANIZING COMMITEE

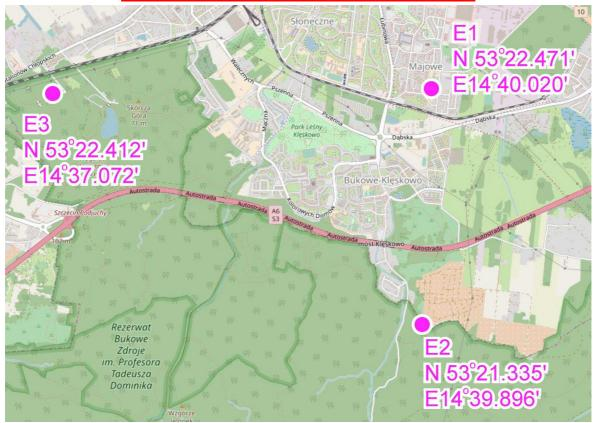
Event Director: Bartłomiej Mazan – tel. 668 009 601 Main Referre: Hubert Świerczyński – tel. 602 74 73 74 Course Setter: Bartłomiej Mazan, Krystian Petersburski

Start Director: Krzysztof Polec Finish Director: Artur Haptar Support SI: Joanna Kotkowiak

4. DATA AND PLACE OF COMPETITION

13-15 October 2018 r. - Szczecin

ATTENTION TO CHANGE COORDINATES



First Day – sprint "Osiedle Majowe" Second Day – classic distance "Brama Czwójdzińskiego" Third Day – shortened distanse "Armatnie Wzgórze"

5. PROGRAMME

19 October (Friday):

From 5:00 p.m. – registration in Event Center (E1) 7:00 p.m. – sprint

20 October (Saturday):

From 8:00 a.m. – registration in Event Center (E2) 11:00 a.m. – start classic distance

21 October (Sunday):

From 8:00 a.m. – registration in Event Center (E2)
9:30 – shortened distance – <u>ATTENTION: CHANGE OF HOUR</u>
12:30 – price giving Ceremony In Event Center (E3) – <u>ATTENTION:</u>
CHANGE OF HOUR

Bukowa Cup V – 19-21 October 2018 – Szczecin bno.szczecin.pl

6. CLOTHES

Sprint – clothing optional

Forest Run – clothing covering the whole body except the head, neck and hands

7. STARTING NUMBERS

All competitors must run with starting numbers. Start numbers will be available in packages starting.

8. RULES

Competition will be held under the provisions of Polish Orienteering Association.

9. CONFIRMATION CP

During the competition will be used the electronic system SPORTident.

10. CONTROL POINTS PROTECTIONS

The control points of the second (E2) and third (E3) competition days were secured against interference by third parties through the sprinkling of confetti and the white-orange marker with the checkpoint code.





11. MEDICAL CARE

The organizer provides medical care.

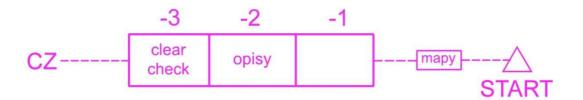
Emergency number: 112 Event Director: 668 009 601

Bukowa Cup V - 19-21 October 2018 - Szczecin bno.szczecin.pl

12. TERMINATION THE RACE

Competitors who are forced to interrupt, must check in at the finish line to inform the Organizers.

13. START PROCEDURE



14. GPS TRACKING

During the competition will be used for GPS tracking of selected competitors.

On the third day the list of competitors who will run with GPS will be determined on the basis of the results after two stages.

List of people with GPS for day 1 and 2.

GPS receivers will be issued to competitors in the first starting box.

M21: Georicke, Fleiss, Jankowiak, Zelenin, Zschäckel

M40: Błachut, Bratz, Rotter, Karachev, Uhlemann

M50: Zschäckel, Schmiedeberg, Troesch, Käding, Boeck, Urbaniak

K14: Szczurko, Kusztelska, Urban, Majewska, Kędzior

K21: Fell, Budna, Jahnz, Reinhardt, Elgelhardt

K55: Movko, Brettschneider, Miroshnichenko, Chernysheva

Link to follow the competitors:

http://trackcourse.com/index.php?mnu=83

15. AREA BANNED

In the area of the competition on the third day there is the Szmaragdowe Lake, which is surrounded by vertical 110-15m vertical treasures. The area has been marked with the 709.0 Out-of-Bounds Area symbol.



16. FIRST DAY (19.10.2018 r.) - SPRINT

Event Center

Gimnazjum nr 7 im. Sybiraków, ul. Zofii Nałkowskiej 33 w Szczecinie GPS N53°22.471′ E14° 40.020′

Map

"Osiedle Majowe" (nr 2018-80-2568-ZPM)

Scale: 1: 4 000, e-2m, format A4

Author: Hubert Świerczyński Timeless: September 2018 Routes: Krystian Petersburski

Time Limit: 90 minut







Description of the area

The area of a typical Polish housing estate from the 1990s along with a park between housing estate. The site is slightly undulating. A normal car traffic is taking place on the estate.

Competitors are subject to traffic regulations

An example of a control point on the night - a pole or goat, reflection with no lantern



Bukowa Cup V - 19-21 October 2018 - Szczecin bno.szczecin.pl

Parking

There will not be organized parking in the Event Center.

Parking lots are available on the estate according to the map.

Start

Start at 19:00

Distance from the Competition Center to take off - 80m.

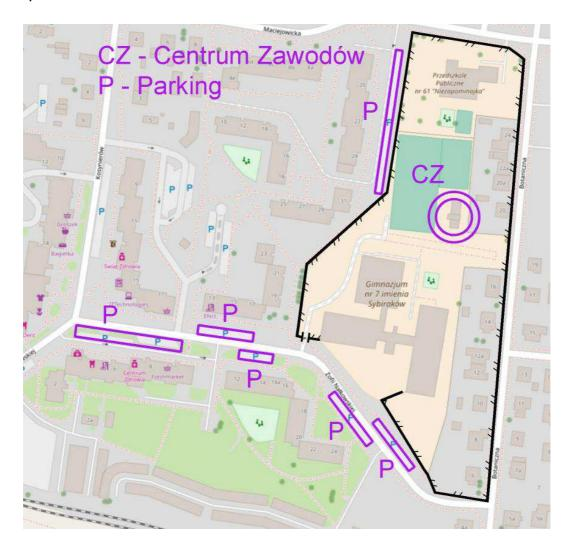
Finish

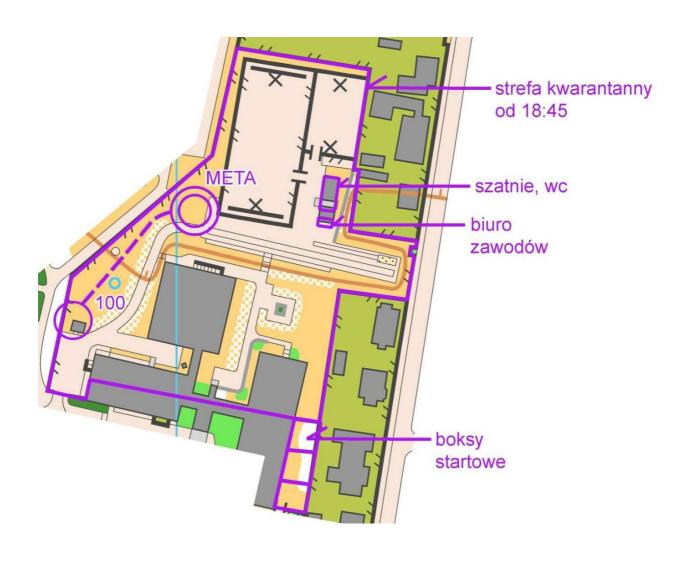
In the Event Center.

At the finish line, maps will be taken, the map will be picked up in CZ after the last Player has started.

Start zone

All Competitors are required to reside in a designated area starting from 6:45 p.m.





17. SECOND DAY (20.10.2018 r.) - classic distanse

Event Center

Forest Clearing near Chłopska Street in Szczecin GPS N53° 21.335′ E14° 39.896′

Map

"Brama Czwójdzińskiego" (nr 2018-82-2570-ZPM)

Scale: 1: 10 000, e-5m, format A4

Author: Artur Dobiecki, Bartłomiej Mazan, Krystian Petersburski, Hubert


Świerczyński

Timeless: August-September 2018

Routes: Bartłomiej Mazan Time limit: 180 minut







The symbol 115.0 (Prominent Landform Feature) was used on the map to mark the jumps for bicycles.





Description of the area

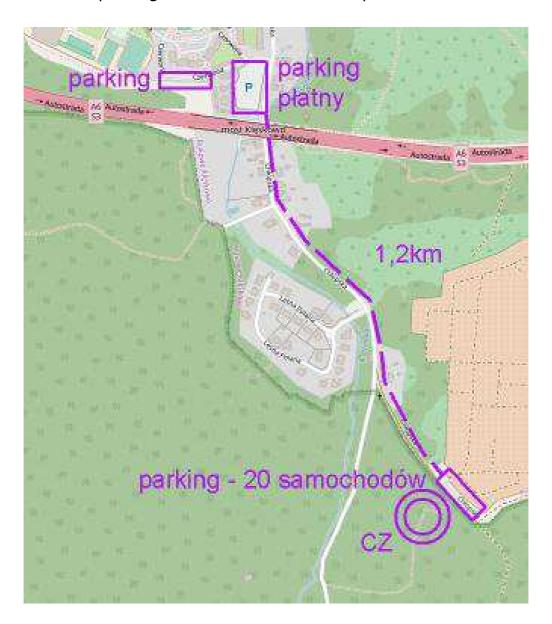
Typical moraine, runnability from the very good to the more difficult with a well-developed road network.

During the second day (E2) there will be 3 points along the route with water marked on the map with the sign 713.0 (refreshment point)



Parking

In the Center of Competition there is a car park for approx. 20 cars Recommended parking on the estate - free and paid



Start

Start at 11:00 a.m.

Distance from the competition center to take off - 1200 m, elevation 5m At the start there will be available bags for the players' things, which will be transported to CZ. Access to the start marked with red tapes.

Finish

In the Event Center.

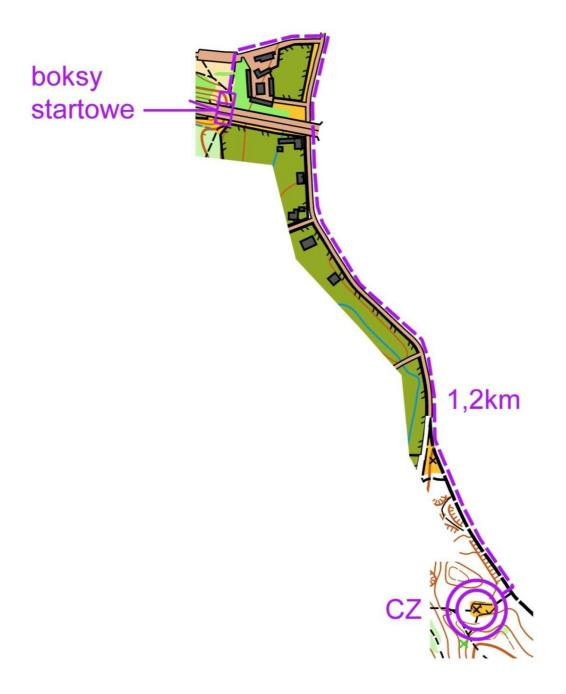
Bufet

In the Event Center will be located a well-stocked buffet.

Bukowa Cup V - 19-21 October 2018 - Szczecin bno.szczecin.pl

Washing

At the Center of the Competition you will be able to wash in a bowl with cold water.



18. THIRD DAY (21.10.2018 r.) – shortened distance

Event Center

Old Grota Restaurant near Grabowa Street in Szczecin GPS N53° 22.412′ E14° 37.072′

Map

"Armatnie Wzgórze" (nr 2018-81-2569-ZPM)


Scale: 1: 10 000, e-5m, format A4

Author: Artur Dobiecki, Bartłomiej Mazan, Hubert Świerczyński

Timeless: August-September 2018

Routes: Bartłomiej Mazan Time limit: 120 minut







Description of the area

Typical moraine, runnability from the very good to the more difficult with a well-developed road network.

During the third day (E3) on point 52, you will find a point with water marked on the pictograms in the last column with a sign



Parking

Parking1 – Event Center – 1,1km Parking2 – Event Center – 1,4km

Start

Start at 9:30 - ATTENTION: CHANGE OF THE HOUR

Distance from the Competition Center to take off - 800 m, 50 m higher At the start there will be available bags for the players' things, which will be transported to CZ. Access to the start marked with blue tapes.

Finish

In the Event Center.

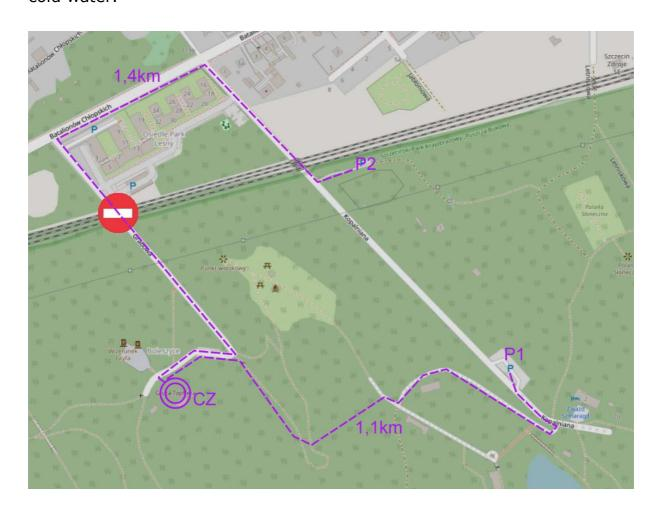
Bufet

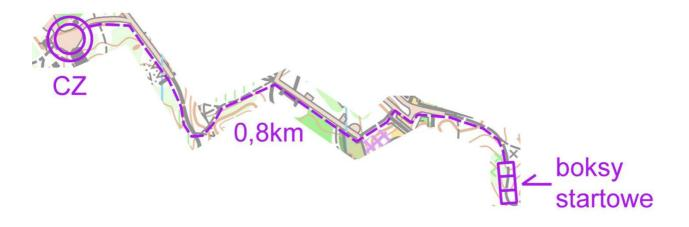
In the Event Center will be located a well-stocked buffet.

Bukowa Cup V – 19-21 October 2018 – Szczecin bno.szczecin.pl

Washing

At the Center of the Competition you will be able to wash in a bowl with cold water.





19. ROUTES PARAMETERS

	First Day		Second Day			Third Day		
Catogory	Length [km]	СР	Length [km]	Climb [m]	СР	Length [km]	Climb [m]	СР
K10N	1.1	6	2.1	90	6	2.4	45	7
K10	1.2	10	1.9	100	9	1.8	55	9
K12	1.3	10	2.3	125	10	3.0	85	15
K14	1.5	13	2.9	200	10	3.3	95	15
K16	2.7	16	3.8	220	15	3.8	120	16
K18	2.9	16	5.4	220	13	4.1	140	19
K20	2.9	16	5.4	275	13	4.1	140	19
K21	3.2	20	6.8	275	17	4.9	150	22
K35	2.7	16	5.6	265	16	4.1	145	19
K40	2.7	16	4.7	230	13	4.0	120	19
K45	2.7	16	4.7	230	13	4.0	120	19
K50	2.0	10	4.1	180	13	3.3	80	18
K55	1.8	12	3.9	160	11	3.1	75	17
K60	1.6	12	3.2	150	12	2.8	60	14
K65	1.6	12	3.0	140	10	2.8	60	14
K70	1.3	10	2.5	130	9	1.9	50	11
M10N	1.1	6	2.1	55	6	2.4	45	7
M10	1.2	10	2.1	100	9	2.6	65	11
M12	1.5	13	2.7	110	9	3.1	85	15
M14	1.9	13	3.5	140	12	3.5	90	17
M16	3.3	17	5.6	250	14	3.9	125	21
M18	3.4	20	6.8	300	15	4.5	155	22
M20	3.4	20	6.8	300	15	4.5	155	22
M21	3.7	26	8.3	375	25	6.4	230	29
M35	3.2	20	6.8	295	17	4.9	145	22
M40	3.2	20	6.3	295	18	4.6	125	21
M45	2.9	16	5.9	270	17	3.9	120	18
M50	2.9	16	5.2	260	15	3.4	100	18
M55	2.7	16	4.7	200	13	3.6	90	17
M60	2.5	15	4.1	160	13	3.3	80	18
M65	2.0	10	3.9	150	12	3.1	75	16
M70	1.8	12	3.4	140	11	2.8	65	14
M75	1.7	12	3.1	120	11	2.3	45	10
Rodzinna	1.1	6	2.1	55	6	2.4	45	7
Open	1.9	13	3.5	130	12	3.5	85	17

20. ACCOMODATION

Primary School No. 47

Jagiellońska Street 59, Szczecin

in days 19.10 (evening) - 21.10 (morning)

The cost of accommodation - 15 zł / person / night

The organizer does not provide hardware to sleep.

On Saturday morning all items from the hall should be moved to the canteen due to the training of dancers, entrance to the halls will be possible only after 18:30. However, the school grounds and the building will be open to competitors.

21. LUNCH

For those who ordered dinners, pickup at SP47 on Saturday at 16:00. Due to the small interest in dinners on Sunday, we had to cancel the order. During E2 and E3, a well-stocked buffet will be placed in the center of the competition.

22. AWARDS

The organizer provides diplomas, medals and souvenirs for places 1-3. In terms of KM-14 for seat 1-6.

23. T-SHIRT

In the Event Center will be able to buy official T-shirt Bukowa Cup – 100zł/t-shirt.



Bukowa Cup V – 19-21 October 2018 – Szczecin bno.szczecin.pl